Landscape Online | Volume 74 | 2019 | Pages 1-24 | DOI 10.3097/LO.201974

Submitted: 7 February 2019 | Accepted in revised version: 18 August 2019 | Published: 10 September 2019

Land Use Guidelines to Maintain Habitat Diversity of Wood-Pastures in the Southern Carpathians Under Projected Climate Change

Abstract

The biodiversity of wood-pastures depends on a balance between human interference and natural vegetation succession, which however is undergoing changes driven by socio-economic factors and climate change. Widely spread throughout Europe, wood-pastures were subject to either intensification or abandonment, leading to habitat segregation and loss. This is currently the fate of large Romanian remnant woodpastures and climate warming further complicates management adaptation.

In a series of simulation experiments, we compared the long-term effects of different land use and climate change scenarios on the habitat diversity of a wood-pasture in the Southern Carpathians (Fundata village, Romania). We tested livestock densities according to management guidelines, complemented with shrub-cutting in order to maintain a structurally-diverse landscape with high habitat values in the light of climate change. We found that significant losses of open pastureland and inclusion into forest, as well as landscape structural simplification and loss of complex habitats can be expected from climate warming, with more severe consequences in a hotter climate perspective. We argue for the re-establishment of the traditional multi-use of wood-pastures at optimum livestock densities in combination with low-intensity shrubcutting, because our study demonstrated that traditional practices offer a balanced compromise between agricultural use and maintaining habitat mosaics that are robust to climate change. Iona Stoicescu^{1*}, Ileana Pătru-Stupariu I.², Constantina-Alina Hossu³, Alexander Peringer⁴

¹⁾Research Institute of the University of Bucharest, ICUB; Transdisciplinary Research Centre Landscape-Territory-Information Systems, CeLTIS, Romania

²⁾ University of Bucharest, Faculty of Geography, Department of Regional Geography and Environment, Romania

³⁾University of Bucharest, Centre for Environmental Research and Impact Studies, Romania

⁴⁾Nuertingen-Geislingen University, Landscape Ecology and Resources Management, Germany

*Corresponding author: Ioana Stoicescu, Research Institute of the University of Bucharest, ICUB; Transdisciplinary Research Centre Landscape-Territory-Information Systems, CeLTIS, Splaiul Independenței nr. 91-95, 050095 Bucharest, Romania. Email: ioana. stoicescu@yahoo.com

Keywords:

wood-pastures, ecosystem modelling, nature conservation management, landscape structure, socio-economic change

Open Access Article distributed under the terms of the Creative Commons Attribution 4.0 International License (CC BY 4.0), which permits unrestricted use, distribution, and reproduction in any medium, provided the original work is properly cited. Landscape Online – www.Landscape-Online.org

Page 1

1 Introduction

In wood-pasture landscapes, grasslands, forests and interconnecting ecotones form a mosaic of habitats, with a high value for nature conservation (Bergmeier et al. 2010; Hartel et al. 2015). Widely spread throughout Europe, a process of segregation threatens these landscapes. Structurally-diverse mosaics with high habitat value shift either to (i) closed forest due to abandonment and subsequent forest succession, or (ii) almost treeless pastures due to intensification and subsequent cutting of isolated tree stands (Bergmeier et al. 2010; Chetelat et al. 2013; Fontana et al. 2014; Gallandat et al. 1995; Plieninger et al. 2015, 2003; Roellig et al. 2018; Vera 2000). In Romania, landscape simplification as a result of wood-pasture loss has recently gained intensity driven by socio-economic changes in the post-communism period(Hartel et al. 2013; Munteanu et al. 2014; Sutcliffe et al. 2015b, 2013). In Western Europe, this process led to significant losses of biodiversity over the past century (Brandt 2003; Hartel et al. 2015; Hartel & Plieninger 2014; Makarewicz et al. 2012; Peringer et al. 2013; Plieninger et al. 2015; Roellig et al. 2018). Today, in the Carpathians, species which rely on the complex habitat structure of wood-pastures become threatened (Beaufoy et al. 2008; Bergmeier et al. 2010; Dorresteijn et al. 2013; Hartel et al. 2014; Hartel & Plieninger 2014; Roellig et al. 2014). The loss of wood-pasture mosaics leads to a decrease in the ecological value of the entire landscape (Hartel & Plieninger 2014; Maruşca et al. 2014; Roellig et al. 2018, 2014; Sutcliffe et al. 2015b). In Romania wood-pastures are still widespread and now require ecologically-sound management strategies (Öllerer 2013; Palang et al. 2006). As wood-pastures origin from the traditional combination of multiple landuse forms, most prominently livestock grazing and tree and shrub-cutting for fire wood, sustainable economic strategies are required for the future to prevent their loss (Huber et al. 2013b; Plieninger et al. 2015; Sutcliffe et al. 2015b).

Wood-pasture landscapes found in the Southern Carpathians differ from those in Western Europe in that they were managed in a traditional manner in

large areas until recent times, whereas traditional Western wood-pastures are often small and scattered relicts. Traditional grazing practices had been preserved in the Romanian Carpathian area. However today, socio-economic changes in the post-communist era led to the decline of the rural population, resulting in poor interest in pasture management and even abandonment (Baumann et al. 2011; Kuemmerle et al. 2009; Loos et al. 2016; Munteanu et al. 2014; Sutcliffe et al. 2013). Similar to many European countries, subsequent tree encroachment has profound implications for the legal state of pastureland. According to the Romanian Forest Code — Law no. 46/2008 (Parliament of Romania 2008), amended and supplemented by Law no. 175/2017 (Parliament of Romania 2017)-Article 2 (paragraph b) and Annex 1 (definition 56, paragraph b), a wood-pasture has a tree cover of less than 40%. In cases were under grazing leads to higher tree cover, the land becomes subject of forest inclusion and management (Romanian Forestry Code, Article 1, paragraph k) and semi-open habitats are lost. Climate change is accelerating tree encroachment even on pastures that are grazed by medium densities of livestock, because significantly of prolonged growing seasons in the mountains. Although certain minimum or maximum values have been proposed for Romanian wood-pasture management (APIA 2017; Marușca et al. 2014), former thin canopy tree stands tend to densify and can be expected to accelerate in the future(Peringer et al. 2016). The lack of pasture management also promotes tree encroachment, because shrub species such as juniper (Juniperus communis) facilitate tree regeneration by providing safe-sites against browsing (Smit et al. 2005). The cutting of shrub and young trees is therefore necessary not only for economic reasons as it was in the past, i.e. the maintenance of a large forage area with high forage quality. Today it appears to be a requirement to prevent wood-pastures from becoming subjected to the inclusion in the Forest Fund - and thus to be segregated from pastureland(Gordon & Prins 2008).

Altogether, Romanian wood-pastures require adapted management strategies that cope with changing socio-economic and climatic factors and that raise the attractiveness of wood-pastures for agriculture again. However, both grazing intensification and tree and shrub-cutting must respect the wood-pasture's mosaic structure, as the high biodiversity is associated with structural diversity (Farina 2006; Hartel et al. 2015, 2014; Hilpold et al. 2018; Olff et al. 1999; Patru-Stupariu 2011; Roellig et al. 2014; Tucker & Beaufoy 2014).

In order to investigate the combined effects of livestock grazing, shrub- and tree-cutting and climate change on vegetation succession and the emergence of habitats, we used the simulation model of woodpasture mosaic dynamics WoodPaM (Gillet 2008, Peringer et al. 2013, 2016, 2017). The model was developed to study these questions in the Swiss Jura Mountains (Gillet & Peringer 2012; Peringer et al. 2013) and recently transferred to the Romanian Carpathians (Pătru-Stupariu et al. 2017; Peringer et al. 2016). WoodPaM is capable of simulating mosaic landscape dynamics for scenarios that combine these three factors of wood-pasture management (livestock density, tree and shrub-cutting, climate change). The results illustrate the effects of the spatial and temporal interactions among these factors on vegetation patterns that are interpreted in terms of habitat value for target species.

In our study we answer the following questions:

1. Are the currently proposed livestock densities for wood-pasture management sufficient to conserve the mosaic structure in the light of climate change?

2. Will tree and shrub-cutting additional to grazing help to mitigate forest-grassland segregation or will pasture clearing promote structural simplification and the loss of ecotones?

3. May shifts in the structure of wood-pasture mosaics driven by long-term climate change be counteracted by adapted livestock densities and tree and shrub-cutting practices?

Altogether, we aim to provide arguments in the formulation of sustainable management guidelines towards the maintenance of a balance between the main functions of a wood-pasture landscapes, i.e. forage, wood and habitat provision.

2 Methods

In the following sections, we present the study area, the interviews on past and current land management practices, the topographic data used for model initialization and the land use and climate change scenarios used for simulations. Fig. 1 shows how data was combined to scenarios and how model output is evaluated.

2.1 Study Areas

Our study area is located in the commune of Fundata (Brașov County, Romania), in the central part of the Bran Passageway crossing the Southern Carpathians (Fig. 2).

The commune of Fundata is situated at 1250-1360 m a.s.l. Its mountain climate is described by an average yearly temperature of 4-6°C and 800-1000 mm of yearly precipitation (Bîrsan and Dumitrescu 2014; Pepene & Popovici 2012). The rolling relief is covered by deep, partly acid soils in alternation with limestone rock outcrops. Forests outside the woodpastures are dominated by European beech (Fagus sylvatica Linn.), whereas inside pastures Norway spruce (Picea abies Linn.) and juniper (Juniperus *communis*) constitute the grassland-forest ecotones and offer safe-sites for beech-establishment (Doniță et al. 2005; Dovčiak et al. 2007; Olff et al. 1999). Fertile pastureland was private even during the communist regime and these properties are fenced and located in the valleys and at the foothills. To the contrary, the hilltop area was part of the commonage land during the communist regime and a large part of it is now extensively used or abandoned (see Appendix 1). It is these commonage pastures, where forest-grassland mosaics are structurally rich and habitat diversity is further enhanced by shallow soils and rock outcrops (Pătru-Stupariu et al. 2017). Continuous land use in Fundata started around 1650 AD with the establishing of permanent settlements (Pepene & Popovici 2012).

The model landscape is a wood-pasture located in the south-western area of Fundata (45.430884 lat. N, 25.260427 long. E, Fig. 3). Old beech forest forms the outer edge of the pasture (Pătru-Stupariu et al. 2011).The pasture itself was recently colonized by spruce and juniper (Fig. 4).

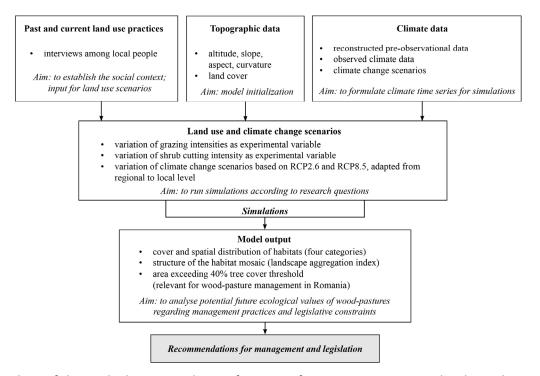


Figure 1 : Flow chart of the study design. Land use information from interviews among local people is combined with topographic data and climate change time series for scenario formulation. Simulation experiments test alternative landscape developments. Model output is analysed regarding nature conservation value and management options.



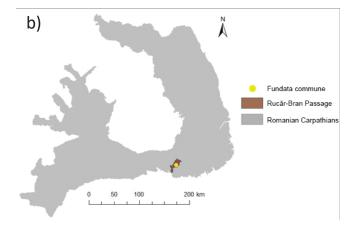


Figure 2: Location of the study area: a) location of Fundata commune in Romania, Europe (Google Maps view); https://goo.gl/maps/VwFUcwANSgu85e9SA, Within the yellow outline: the Romanian Carpathians (extent of zoom in fig. b).
b) location of Fundata commune, Braşov County, Rucăr-Bran Passage) in the bow of the Romanian Carpathians



Figure 3: Aerial view of the study area. Widespread encroachment of juniper and spruce is dominant between years 2013 and 2018 on steep slopes with rock outcrops, whereas plains with deep soils in the centre of the pasture remain almost treeless (topographic maps are shown in the Supplementary Material, Appendices 1 to 3).

Landscape Online 74 (2019) - Page 5

Some of the juniper and spruce individuals already exceed two meters in height (Fig. 5) and increasingly shade the herb layer dominated by *Nardus stricta*. The pasture is a small part of the commonage area free of fences so that livestock may freely roam without further shepherding. Grazing is of low intensity and non-systematic (Maruşca et al. 2014) and there is a lack in maintenance measures (such as shrub clearing). The pasture well represents the general trend of shrub and tree encroachment of wood-pastures in the area.



Figure 4: Image from the model landscape (the eastern area of the pasture). August 2014. Limestone rock outcrops; pasture colonization is performed by spruce (*P. abies*); another abundant key species: juniper (*J. communis*).



Figure 5: Images from the model landscape, Fundata village, Braşov County. August 2014. Dominant woody plant species: beech in the pasture surroundings; spruce and juniper in the pasture itself. Inside juniper shrubs, even beech is about to establish (safe sites in nurse shrubs; Olff et al. 1999; Olff & Ritchie 1998; Peringer et al. 2015; Vera 2000).

2.2 Interviews on past and current land use practices

In order to collect information on past and current pasture management and grazing activities, semistructured interviews were conducted among Fundata villagers (N=20). Local people were selected through a snowball sampling technique strategy (Flynn 1973) combined with random sampling. The snowball sampling strategy was applied to capture the main group of individuals that are informed about the grazing practices, their extent and intensity. The random sampling was selected to fully cover all the age classes (except for citizens younger than 18 years old), gender and various professions (Tab. 1).

Table 1: Interviewees' characteristics

Profession	Number of interviews
Farming	7
Education	2
Health	2
Commercial	2
Technical	2
Retired	5
Gender	
Male	12
Female	8
Age group	
19-35 years old	5
36-50 years old	5
51-60 years old	7
Over 65 years old	3

Interviews with local people were conducted in the local language, in different locations, including the Fundatatown hall, public spaces within the village or citizens' homes. The interview was structured into the following sections: (i) local people's knowledge about past and current land management practices with a focus on grazing pressure, (ii) local people's perception about signs of land use intensification or abandonment and (iii) interviewees' profile (gender, age and profession). The questions were asked in a direct manner (face-to-face) and adapted to targetgroup typology (using different words for the same content e.g. for the young and the old). The answers of the interviewees were transcribed during the interview sessions by an assistant and the length of the interviews varied between 30 and 40 minutes.

The interviews were subject to content analysis. We used the results to form a general perspective regarding land management (refer to the results section 3.1), which was the basis for the formulation of land use scenarios for simulations (section 2.6).

2.3 The WoodPaM model

WoodPaM is a spatially explicit deterministic model, able to simulate vegetation dynamics in mountain wood-pastures (Gillet 2008; Peringer et al. 2016, 2013). It is a grid-based model (square cell size is 25 m \times 25 m) that operates at a yearly time step. At cell level, WoodPaM simulates the succession of herb-layer communities and the dispersal, establishment and growth of woody vegetation that are both influenced by grazing and browsing impacts of livestock and climate (elevation above sea level, continentality, slope exposition). At landscape level, WoodPaM simulates the dispersal of tree species (in neighbouring cells, as well as long-distance) and selective habitat use of livestock. Habitat selectivity considers herbaceous forage availability, tree cover and steepness of slopes. Thereby, a feedback loop is established in the model between the grazing and browsing impacts on vegetation at cell level and the tree cover distribution at landscape-scale. The feedback is further conditioned by the topography and the meso-climate. Based on this hierarchical and process-based structure, WoodPaM mimics the emergence of forest-grassland mosaics following livestock-vegetation-climate interactions. A detailed model description is given in Gillet (2008) and Peringer et al. (2016, 2013). In our study, we used the same model version as applied in Peringer et al. (2016), in which the model was transferred from the Swiss Jura Mountains and calibrated to our study site in the Romanian Carpathians.

2.4 Topographic data used as model input

In order to initialize the WoodPaM model, the following topographic data was used (details are given in the Appendices 2 and 3 in the Supplementary Material):

- altitude (digital elevation model 1:25 000, from LiDAR data),
- slope, aspect and curvature computed from the digital elevation model.

The model landscape covers the pasture area shown in Fig. 1.3 and consists of 841 grid cells (25 x 25 m2). Hills and valleys as well as slopes and plains are well expressed. Rock outcrops were estimated from the combination of terrain slope and curvature based on the method used in the Swiss Jura Mountains (rock is exposed on convex surface and increasingly with steepness; Peringer et al. 2013) and fit the observed pattern well (Fig. 3 and 4). The model landscape therefore well represents the terrain characteristics of commonage pastures in the area. Its size is large enough to allow for the simulation of self-organization processes in vegetation pattern formation. On the other hand, the area is small enough to clearly demonstrate mosaic pattern shifts following the scenarios.

2.5 Climate time series

The climate data used for the simulations, namely the mean monthly temperature and monthly precipitation sum, is divided into three categories:

i) for the pre-observations period (1-1961 AD), stochastic climate was compiled based on reconstructions of annual temperature fluctuations (data source: Moberg et al. 2005). Seasonal variability was generated stochastically based on the standard deviations of the observed data. This early period was important for the model spin-up (refer to section 2.6). Fig. 6 displays the pre-observational period between years 1650 and 1960 (termed PRE-OBS).

ii) for 1961-2016 AD observations were at hand from the Fundata Meteorology Station (1376 masl) (Fig. 6, termed OBS), provided by the National Meteorology Agency from the ROCADA dataset (Bîrsan & Dumitrescu 2014);

iii) for 2017 to 2099 AD, two climate change scenarios were adapted from regional to local level based on the IPCC scenarios RCP2.6 and RCP8.5, using the EUROCORDEX dataset (Bojariu et al. 2015; Jacob et al. 2014) provided by the Romanian National Meteorology Agency. Fig. 6 shows the "cool" scenario CLIM2.6 (temperatures in orange and precipitation in medium-dark blue) and the "hot" scenario CLIM8.5 (temperatures in dark orange and precipitation in dark blue).

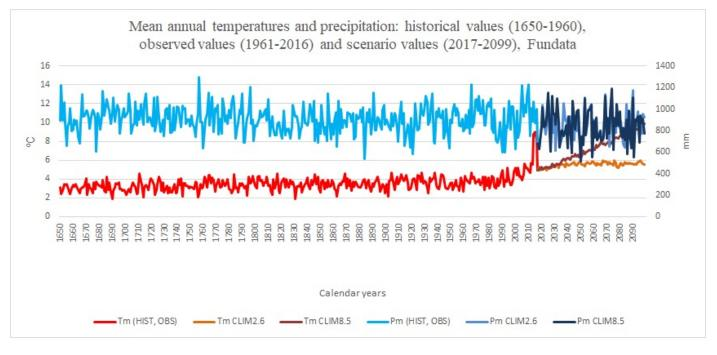


Figure 6: Climate time series for simulations shown as yearly average temperatures (red/orange shades) and precipitation sum (blue shades). It is composed of: part of the pre-observation period used for model spin-up (PRE-OBS, 1650-1960), observed values (OBS, 1961-2016) and climate change scenarios based on RCP2.6 (CLIM2.6) and RCP8.5 (CLIM8.5), adapted from regional to local level.

2.6 Design of simulation experiments: land use and climate change scenarios

All simulations started with a model spin-up period without grazing (years 1-1650 AD), which allowed for the development of a mixed forest community consisting of beech and spruce (tree species that are present in the landscape today). Cattle grazing started in calendar year 1650 AD (Pepene & Popovici 2012) with livestock densities that gradually varied in between 0.3 and 0.7 adult bovine units per hectare (ABU ha⁻¹) with steps of 0.1 ABU ha⁻¹ (grazing scenarios). Throughout the simulation interval (1650-2099 AD), the grazing intensity was maintained constant for each scenario and grazing duration was 120 days per year (short growing period of mountain climate). The cattle forage consumption was also held constant at current level. Therefore. we did not account for fluctuations in historic landuse and less productive breeds in the past. These shortcomings were disregarded, because we aimed to test the future consequences of current practices. Grazing pressure was estimated in ABU ha⁻¹ (adult bovine units per hectare) according to the definition provided by the Romanian Guide for Pastoral Management: "An adult bovine unit represents the load or the livestock for one hectare of pastureland and is established according to the green forage production per hectare, as well as the green forage needs of an animal for one day or for a certain amount of time." (Maruşca et al. 2014). Depending on the livestock types foraging in the pasture (cattle of different ages, sheep etc.), the conversion into ABU can be made according to the methodology provided by the Romanian legislation (MADR 2013).

The variation of livestock densities aims to test the consequences of future under-use of the pastures, as it was indicated by the interview results (refer to section 3.1), and of future intensification (in case subsidies raise interest again, section 3.1). The values cover the range in between the minimum and the maximum grazing pressure according to Romanian official documents and legislation in the field of pasture management:

• 0.3 ABU ha⁻¹ is the minimum permitted stock density for permanent pastures, according to Article 7(1) of the Ordinance no. 544/2013 regarding the methodology to calculate pasture optimum stock density, issued by the Romanian Ministry of Agriculture and Rural Development

(MADR 2013). this Moreover, minimum threshold is one of the conditions under which a pasture can be considered eligible for European subsidies, according to the Emergency Ordinance no. 34/2013 (Government of Romania 2013), art. 9, par. 6. This value is also part of official documents issued by Romanian authorities, such as The Informative Guide for Beneficiaries of the Environment and Climate Measures of the National Rural Development Program 2014-2020 (APIA 2017) and The Farmer's Guide on *Ecoconditionality in 2017*, issued by the Romanian Ministry of Agriculture and Rural Development (MADR 2017).

- 0.5 ABU ha⁻¹ is the (current) optimum livestock density suggested by ty (Maruşca, personal communication in November 2014).
- 0.7 ABUha⁻¹ is proposed as the maximum grazing pressure (APIA, 2017) for grasslands of high importance for bird species (*Crex crex*) and butterfly species (*Maculinea sp.*).

For shrub-cutting, two scenarios were defined that represent active pasture clearing for maintenance and no additional pasture management apart from grazing. The variation of shrub-cutting aims to test the consequences of the future (re-)establishment of pasture management (supported by subsidies) or the disregard, as it was indicated by the interview results (refer to section 3.1). Shrub-cutting frequency was yearly as recommended in the Romanian farmers' guide for pasture management (Maruşca et al. 2014). Extent of shrub-cutting was 50% of the model landscape with randomly selected grid cells. Thereby, in the neighbourhood of managed grid cells, a certain cover of shrubs is respected as favourable for biodiversity conservation and in irregular distribution (Gallé et al. 2017; Nikolov et al. 2011). Thereby, landscape structural simplification by large clear-cut areas is avoided. Shrub and tree cutting was introduced starting in year 2020, in order to test if pasture cleaning practices help mitigate forest-grassland segregation in the context of climate change scenarios. The intensity of pasture cleaning was maintained constant from year 2020 until 2099.

Each grazing scenario was tested in combination with each shrub-cutting scenario and with the two climate change scenarios, which lead to a total number of 20 scenarios simulated with WoodPaM (Tab. 2).

2.7 Analysis of model output

For each scenario, we analysed the structural complexity of the simulated landscapes, using the landscape aggregation index AIL (He et al. 2000), which distinguishes disperse vs. compact distributions of habitat types (Gallandat et al. 1995, Legend table of Appendix 4). A low value of the AIL corresponds to disperse habitat mosaics, while a

Table 2: Definition o	f scenarios: 5 grazing pressures	(Gr) are combined with	two shrub-cutting scenarios

	Definition of scenarios							
Livestock density		· · · · .		Gr0.4 (0.4 ABU ha ⁻¹)	Gr0.5 (0.5 ABU ha ⁻¹)	Gr0.6 (0.6 ABU ha ⁻¹)	Gr0.7 (0.7 ABU ha ⁻¹)	
Scenario								
Climate change: CLIM2.6	Shrub- cutting (SC)	n	Gr0.3-CLIM2.6, noSC	Gr0.4- CLIM2.6, noSC	Gr0.5- CLIM2.6, noSC	Gr0.6- CLIM2.6, noSC	Gr0.7- CLIM2.6, noSC	
	Active no/yes	У	Gr0.3- CLIM2.6, SC	Gr0.4- CLIM2.6, SC	Gr0.5- CLIM2.6, SC	Gr0.6- CLIM2.6, SC	Gr0.7- CLIM2.6, SC	
Climate change: CLIM8.5	Shrub- cutting (SC)	n	Gr0.3- CLIM8.5, noSC	Gr0.4- CLIM8.5, noSC	Gr0.5- CLIM8.5, noSC	Gr0.6- CLIM8.5, noSC	Gr0.7- CLIM8.5, noSC	
	Active no/yes	У	Gr0.3- CLIM8.5, SC	Gr0.4- CLIM8.5, SC	Gr0.5- CLIM8.5, SC	Gr0.6- CLIM8.5, SC	Gr0.7- CLIM8.5, SC	

(SC y/n) and two climate change scenarios (CLIM).

high value indicates mosaic pattern segregation. The Romanian Forest Code defines wood-pastures with a tree cover of less than 40 % (Parliament of Romania 2008). In order to illustrate how vegetation dynamics influences land management options, we calculated the area where tree cover was simulated to exceed 40 % and where, subsequently, land would risk the inclusion into the *National Forest Fund* (hence the exclusion from the pastoral management, leading to mosaic landscape segregation).

We compared the results for three analytical time steps, namely years 2013, 2050 and 2099. 2013 corresponds to the most recent aerial image of the pasture (Fig. 3) within the observed climate time series, 2050 to near and 2099 to far climate change (diagrams in Fig. 7).

3 Results

3.1 Interview results

70% of the answers suggest that landscape changes in the past years have been caused mainly by socioeconomic factors. In the communist regime, Fundata villagers have been using a large commonage pastureland. After recent shifts in land ownership, most of the commonage area has become private and underused. Regarding management practices, all of the interviewees view the wood-pasture as poorly managed and point out that shrub clearing is highly neglected.

20% of them consider this to be caused by the migration of the young population towards urban areas, while 15% point out the misuse of subsidies received for pasture management. 95% of the locals point out intensive clear-cuts in the neighbouring forests and therefore economic interest in forestry instead of grazing and shrub-cutting.

Based on these results, we integrated two points into the design of land-use scenarios: (i) Current underuse and poor management is modelled by scenarios with low grazing pressure and absence of shrub-cutting. (ii) Appropriate use of subsidies might shift the economic interest from forest back to the pastures, which is modelled by scenarios with high grazing pressure and active shrub-clearing. For the scenario design refer to section 2.6.

3.2 Simulation results

The simulation results are shown in terms of the gradient analysis for varying livestock densities. Fig. 7 shows our key landscape state variables, i.e. the total area in which tree cover exceeds 40% (EX40%, black) and the landscape aggregation index (AIL, grey) in order to indicate landscape structural diversity. Both are plotted against the simulated grazing pressures with and without shrub cutting and for both climate change scenarios.

This aggregated form of model output is complemented in Appendices 4 and 5 with maps of simulated habitat mosaics for all scenarios. Here we also show maps of the potential future loss of woodpasture area by forest inclusion, illustrating for each simulated landscape the areas where tree cover exceeds 40%.

3.1.1 Results for recent climate

The model output for year 2013 AD (first row in Fig. 7) well reproduced the recommendations of Maruşca (2014) for pasture management based on the experience of the past. Namely optimum grazing pressure (0.5 ABU ha-1 in Fig. 7) maintained the entire pastureland at its highest landscape structural diversity (AIL, grey line, was lowest) and tree cover was below 40 % (black line) in the entire landscape.

Also the recommended minimum livestock density (0.3 ABU ha⁻¹) kept almost two thirds of the pasture area in a semi-open state, but one third presented the risk of forest inclusion. Structural diversity was simpler due to widespread tree and shrub encroachment and lack of true open pasture (Appendix 4). The maximum livestock density (0.7 ABU ha⁻¹) led to almost treeless pasture (Appendix 4) and subsequent simpler landscape structure.

3.1.2 Results for climate change scenarios in the absence of shrub-cutting

For the future, the model suggests that the relation among grazing pressure, open pastureland and landscape structural diversity remarkably depends on hot vs. cool climate change perspectives (diagrams for near and far climate change in rows 2 and 3 in Fig. 7). In the absence of shrub-cutting (solid lines), areas with more than 40 % tree cover increased with climate warming and the increase was stronger in

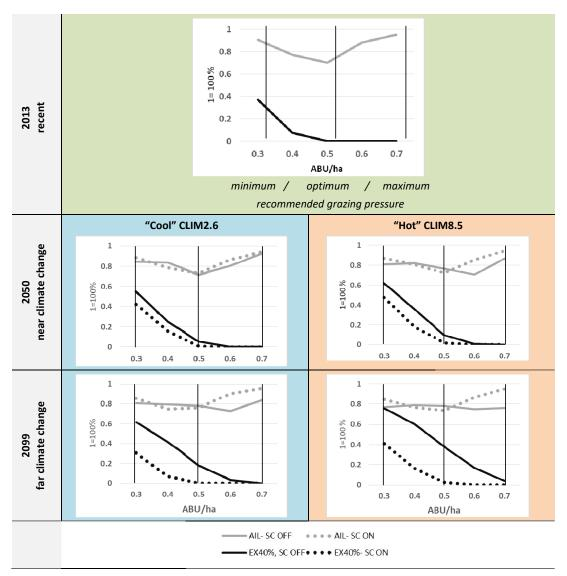


Figure 7: Variation of landscape properties (lines) along the gradient in grazing pressure (X-axis) for the two climate change scenarios (columns) at the analytical time steps 2013, 2050 and 2099 AD (rows). The lines indicate the landscape structural diversity (AIL) in grey and the percentage of the pasture area where tree cover exceeds 40% in black. Continuous lines indicate scenarios, which do not include shrub-cutting (SC OFF); dotted lines indicate scenarios, which include shrub-cutting (SC ON).The climate change scenarios are separated in columns (CLIM2.6 left side, CLIM8.5 right side).

hotter climate (black lines generally rose to higher values). Regarding historic optimum grazing (0.5 ABU ha⁻¹), the potential loss of open pastureland by forest inclusion was double for hotter than for cooler climate change (compare values for area with 40 % tree cover at 0.5 ABU ha⁻¹ among climate change scenarios at time steps 2050 and 2099 AD). Regarding minimum grazing (0.3 ABU ha⁻¹), the trend was similar: the area with tree cover exceeding 40 % almost doubled after far future climate warming, but the differences among cooler and hotter climate were less pronounced. Maximum grazing (0.7 ABU ha⁻¹) always maintained open pastureland. The other

way round, the maintenance of similar proportions of open pastureland required an increase of livestock densities of about 0.1 ABU ha-1 in the near future (2050 AD) and 0.2 ABU ha⁻¹ in the far future (2099 AD, note the shift of the black solid lines towards right hand side).

It appeared that, in general, the optimum landscape structural diversity (grey solid lines)also shifted towards higher grazing pressures with climate warming (the location of lowest AIL shifted to the right along the grazing pressure gradient). This process was accelerated with hotter future climate (compare the location of lowest AIL in 2050 between the cool and the hot climate change scenario). In the cool climate perspective, optimum

grazing was able to maintain the highest landscape structural diversity for the near future. In the far future of a hot climate perspective, no true optimum grazing pressure can be identified (the grey solid line is almost horizontal in 2099). Moreover, the AIL value was above 0.7 for all grazing pressures, which indicates a general landscape structural simplification regardless livestock densities.

3.1.3 Results for climate change scenarios in the presence of shrub-cutting

The presence of shrub-cutting was generally able to maintain the historic relation between open pastureland and grazing pressure and therefore to mitigate the impact of hotter climate. Our results show that, if the historic optimum grazing (0.5 ABU ha⁻¹) is combined with shrub-cutting practices, the pasture is prevented from exceeding 40 % in tree cover even in a far and hotter future (in Fig. 7, the black dotted lines in all diagrams touch zero at 0.5 ABU ha⁻¹). This would conserve pastureland and prevent the woods to be legally included into forest.

Shrub-cutting also maintained historic landscape structural diversity for low and optimum grazing pressures (compare the grey dotted lines among all diagrams of Fig. 7, with a minimum around the optimum grazing pressure of 0.5 ABU ha⁻¹). In the cases of grazing pressure being higher than optimum however, shrub-cutting on the one hand side helped to maintain open pastureland (the area with tree cover more than 40 % was around zero), but landscape structure was simplified (values of AIL increased, grey dotted lines compared to grey solid lines in Fig. 7). This effect is remarkable, because in general the introduction of stochasticity into the model (i.e. random selection of cut-down cells) should disperse the habitat pattern and therefore increase structural diversity, but simulated negative ecological effects from combined cutting and grazing outweighed.

4 Discussion

4.1 Landscape modeling

The incompatibility between the timeframes of tree development and human life expectancy does not allow for conducting experiments in real-world silvopastoral systems(Pălăghianu 2016; Perry & Enright 2006). We therefore conducted a landscape modelling study in order to project the potential impacts of climate change on wood-pastures in the Southern Carpathians. We tested land use options for mitigation in a series of hypothetical experiments. Our systematic approach basically followed the analysis of pattern and process relationships along a gradient of grazing pressure. We additionally considered shrub-cutting for being the traditional measure of pasture management. The future variability of grazing pressure and shrub-cutting action was based on the perception of local stakeholders of current and historic land management and the use of subsidies as well as on the existing regulations for pasture management. We expanded the scope of previous studies in wood-pastures of the Southern Carpathians (Peringer et al. 2016 based on historical observations) by the consideration of two climate change scenarios (following Peringer et al. 2013 in the Swiss Jura Mountains) and by the consideration of the traditional multi-use of wood-pastures (combined analysis of grazing and shrub-cutting following Gillet & Peringer 2012). This framework allowed us to test existing management guidelines for Romanian wood-pastures under future climatic conditions and to propose mitigation measures for climate change impacts.

Regarding the climate change scenarios, the scenario RCP2.6 (van Vuuren et al. 2011) may already be considered implausible regarding temperature levels and extreme events that are major drivers of ecological dynamics, because in recent years the temperatures have already exceeded the projection towards the end of this century (2099 AD). Even in the case of the hot and pessimistic scenario RCP8.5 (Riahi et al. 2011), observed temperatures in 2015 and 2016 at the Fundata weather station have been higher than those projected for 2017-2050. Therefore, simulated changes in landscape structure

appear to be more likely under the hot climate change scenario than under the cool climate change scenario. Moreover, as climate change scenarios lack recently observed strong fluctuations and extremes, shifts in wood-pasture mosaics can be expected to occur earlier and more abruptly than demonstrated by our simulations, because extremes may trigger qualitative changes in ecological dynamics. Altogether, our suggestions for adapted management may be more urgent than indicated by the simulation's timeframe.

Another simplification in our scenarios is that the simulated grazing and shrub-cutting intensities were held temporally-constant. On the one hand side this is unrealistic. On the other hand side it allowed the clear demonstration of climate change impacts as the unique driver of landscape dynamics in our scenarios. As testing management guidelines in the light of climate change is the innovation of our study, we chose this simple but focused design in order to demonstrate fundamental relationships.

To do so, we highly aggregated the detailed model output (refer to the supplementary material) to the display of key landscape state variables along the gradient in grazing pressure and for the presence or absence of shrub-cutting. The key variables were selected to explain landscape structural diversity and thereby the provision of typical habitats of wood-pastures, i.e. forest-grassland mosaics with interconnecting ecotones (landscape aggregation index AIL following He et al. 2000). The area where tree cover exceeds the 40% is based on a legislative threshold that strongly limits future pasture management (refer to the methods section 2.7) and was selected in order to demonstrate the risk of future long-term habitat loss. This approach allowed for a clear illustration of changes in ecological values and in responsibility (delegation between forestand pasture-related authorities) under different management options and future climate change. All conclusions from the diagrams were plausibilitychecked based on the maps of landscape dynamics in the supplementary material.

4.2 Climate change impacts on the ecology of wood-pastures

Mountain ecosystems are among the ones where climate change impacts most (Beniston 2005, 2003). In mountain wood-pastures, the following climatic constraints are most importantly altered by climate change and are modelled by WoodPaM: the length of the growing season and the coldness of winters (Peringer et al. 2013). Longer growing seasons basically promote the accumulation of biomass. For the herb layer this means larger amount of forage for livestock. For shrubs and trees this means faster growth and larger amount of seeds (anemochory and zoochory prevail in the reproduction of woody species in the study area). The damage of severe frost events to tree seedlings is reduced.

Altogether, climate change accelerates tree encroachment, because of more frequent and facilitated establishment of seedlings (Peringer & Rosenthal 2011), their faster growth and reduced browsing damage (Smit et al. 2015; Vandenberghe et al. 2007). The latter is a consequence of the relative decrease of grazing pressure for a given herd size if forage is plenty. Moreover, longer growing seasons allow trees to tolerate more shade and this leads to densification of the canopy with climate warming where in historic times thin mountain forests dominated (Peringer et al. 2015).

Two consequences arise from climate change for the ecological value of wood-pastures in our study and were demonstrated by the model. First, the relative decrease of grazing pressure in combination with facilitated tree and shrub encroachment leads to the maintenance of reduced areas of open pasture by a given herd size, because tree and shrub seedlings that encroach pasture are damaged less and regenerate faster from browsing in prolonged growing seasons. Second, tree canopy densification reduces the forage in former thin canopy forest. In turn, livestock disregards forest for grazing. Forest-grassland mosaic segregation is the consequence and the loss of interconnecting, species-rich ecotones(Peringer et al. 2015). Our simulation results demonstrate both effects that were observed in wood-pastures of the Swiss Jura Mountains and our Romanian study area during the past decades as a combined consequence

of recent climate warming and land use change (Chetelat et al. 2013; Peringer et al. 2016, 2015)

In order to break this natural trend of mosaic pattern simplification and subsequent loss of habitats, landscape structure requires direct human interference. Here, shrub-cutting is the traditional method that created historic diverse landscape mosaics. However, shrub-cutting may not only focus on encroached pastureland but also on thin canopy forest, where otherwise tree seedlings may readily establish protected by shrubby understory and densify the forest canopy later on. Our modelling of random dispersion of shrub-cutting in the forest-grassland mosaic mimics this approach and demonstrates the beneficial consequences for landscape structural diversity.

4.3 Guidelines for wood-pasture management

Many studies made clear that wood-pastures require a degree of human interference that is balanced with natural processes in order to maintain habitat diversity and corresponding biodiversity. Both abandonment and undergrazing, as well as overgrazing and extensive pasture-clearing will lead to the loss of mosaic structures (e.g. Chételat et al. 2013), which are moreover highly sensitive to climatic variability (Peringer et al. 2013). Regarding livestock density and pasture management, guidelines were formulated for the Southern Carpathians based on experience of the past (Romanian Ministry of Agriculture and Rural Development MADR 2013; Maruşca 2014; APIA 2017).

However, currently proposed livestock densities did not show to be sufficient to maintain wood-pasture mosaics and their specific biodiversity without additional shrub-cutting in the future (research question 1). Significant losses of open pastureland and inclusion into forest as well as landscape structural simplification and loss of complex habitats can be expected from climate warming, with more severe consequences in a hotter climate change perspective. This problem is already widespread throughout Romania (Maruşca 2014; Sutcliffe et al. 2015a). In the absence of shrub-cutting, only maximum grazing will maintain the open pasture area in the future. Our interviews showed, however, that due to the ongoing exodus from rural areas and stronger economic interest into forest than pasture, this is an unlikely scenario.

Care is needed, however, in the call for more intense pasture management in the future driven by appropriate allocation of subsidies (as requested by the local community of Fundata in our interviews and following the The Farmer's Guide on Ecoconditionality in 2017, issued by the Romanian Ministry of Agriculture and Rural Development MADR, 2017). The effects of combined grazing and shrub-cutting were shown to depend on the grazing pressure. Shrub-cutting may have beneficial effects for low to optimum livestock densities, but may have devastating effects at maximum grazing pressures (question 2). At currently proposed optimum grazing pressure (Maruşca 2014), shrubcutting demonstrated the potential to mitigate climate warming impacts (loss of open pasture and complex habitats through forest encroachment and landscape structural simplification).

4.3.1 Recommendation of traditional multi-use of wood-pastures

We recommend the re-establishment of the traditional multi-use of wood-pastures at currently proposed optimum livestock densities (0.5 ABU ha⁻¹, Maruşca 2014) in combination with low-intensity shrub-cutting. Thereby our study demonstrated that traditional practices offer a balanced compromise among agricultural use and habitat mosaics that are robust to climate change. Therefore, we argue to direct subsidies to traditional multi-use rather than to the intensification of grazing pressure by larger herd sizes and necessary infrastructure (watering places and shelter).

Regarding wood-pasture ecology, the benefits of traditional multi-use to counteract climate change impacts are plausible. Shrub-cutting is appropriate to counteract the climate change driven development of dense canopy thickets avoided by livestock, which will therefore segregate from the pasture and turn into forest. Shrub-cutting also offers the opportunity to maintain the optimum livestock density of 0.5 ABU ha-1, which is important for the biodiversity and ecosystem services of the herb layer. The Romanian Guide for Pastoral Management (Maruşca et al. 2014) recommends the optimum livestock density in order to maintain a high pastoral value

for a permanent pasture dominated by Nardus stricta (which is the case for the study area) and to avoid ABU ha-1soil erosion. Low-intensity of shrubcutting is important, because a moderate cover of shrubs serves the prevention of soil erosion in steep mountain terrain (Maruşca et al. 2014) and provides important habitats (Gallé et al. 2017; Tölgyesi et al. 2017). Cutting isolated trees should also be avoided because of their high ecological value(Kirby and Watkins, 2015; Hartel et al., 2017a; Roellig et al., 2018).

4.3.2 Livestock grazing as exclusive management option

In cases where shrub-cutting is difficult to practice, e.g. in steep and rocky terrain, or when labour lacks in (depopulated) remote regions, a moderate increase of grazing pressure (0.1 ABU ha⁻¹ in our case) in the near future and an increase towards maximum grazing pressure (0.2 ABU ha⁻¹) in the far future is recommended to maintain pastureland.

The requirement of increasing livestock densities is plausible regarding the increase of forage production by the herb layer with prolonged growing seasons. However, care is needed, because exceeding the optimum grazing pressure might evoke soil erosion and shifts in the biodiversity of the herb layer.

The application of grazing with larger herds as an exclusive management option comes with some further constraints regarding the conservation of landscape structural diversity and pastureland. Without shrub-cutting, the structure of the grassland-forest mosaic is pre-determined by topography and soil (Pătru-Stupariu et al. 2017; Peringer et al. 2017) leading to treeless pasture on deep colluvial productive soils (preferred forage grounds) and woods on unattractive sites for foraging (steep slopes, shallow unproductive soil, Peringer et al. 2017). This livestock-vegetation interaction in complex terrain is causal for the emergence of mosaic patterns in mountain pastures and it becomes more pronounced the stronger the three factors are (i.e. faster vegetation growth, higher grazing pressure and terrain complexity). In our results, the interaction of vegetation and grazing becomes stronger with climate warming due to increased forage production in prolonged growing seasons (on

deep soil) and due to facilitated tree regeneration and growth. As a consequence, comparatively rich mosaic patterns emerged in our simulations for warmer climate under all grazing pressures, even under low and maximum grazing pressures. Regardless these results, it should be clear however that only high grazing pressures maintained open pastureland, whereas rich mosaics for low grazing pressures are in fact mosaics of densely wooded habitats subject to forest inclusion. Moreover, such landscape structural diversity is closely coupled to a rich topography, which is the characteristic of mountain pastures. Wood-pastures in plain areas probably show devastating developments in hotter climate, because drought is likely to limit vegetation regeneration and to weaken the livestock-vegetation interaction, and topography pre-determines mosaic patterns to a lesser extent.

5 Conclusions

Our work demonstrates that landscape modelling can provide coherent arguments in the sense of mitigation between climate change and the conservation of wood-pasture ecosystem services. Moreover, we establish a functional relationship among pasture management and ecological values as a basis for the conceptualization of subsidies. We underpin the necessity of adapting the current management by taking into account the following aspects.

Firstly, to proceed grazing with current low livestock densities and poor pasture management (absence of shrub-cutting) will threaten large parts of pastureland with tree encroachment and legal inclusion into forest. Future restoration options will then be highly difficult. Such severe consequences are more likely in a (realistic) hotter climate change perspectives within the next decades.

Secondly, the re-establishment of the traditional multi-use of wood-pastures, i.e. currently proposed optimum grazing pressure in combination with lowintensity shrub-cutting, is recommended to maintain the historic landscape structural diversity, key habitats for threatened species (open pastureland and grassland-woodland ecotones) and ecosystem services (livestock breeding, prevention from soil erosion). The ecological values appear to be robust even against a hot climate change perspective. We therefore argue to focus future subsidies on traditional management.

Lastly, to stepwise increase herd sizes of livestock up to recommended maximum levels is a tool to maintain pastureland and structural diversity where shrub-cutting is impractical or when subsidies lack. Care is needed however regarding herb layer biodiversity, erosion and topography suitability.

Acknowledgements

This work was supported by the Swiss Enlargement Contribution in the framework of the Romanian-Swiss Research Program, project WindLand, project code: IZERZO_142168/1 and 22 RO-CH/RSRP.

References

- APIA, 2017. Ghid informativ pentru beneficiarii măsurilor de Mediu și Climă ale Programului Național de Dezvoltare Rurală (PNDR) 2014-2020.
- Baumann, M.; Kuemmerle, T.; Elbakidze, M.; Ozdogan,
 M.; Radeloff, V.C.; Keuler, N.S.; Prishchepov, A.
 V.; Kruhlov, I. & Hostert, P. 2011. Patterns and drivers of post-socialist farmland abandonment in Western Ukraine. *Land use policy* 28, 552–562. DOI:10.1016/j.landusepol.2010.11.003
- Beaufoy, G.; Jones, G.; De Rijck, K. & Kazakova, Y. 2008.
 High Nature Value farmlands: Recognising the importance of South East European landscapes-Final summary report (Bulgaria & Romania), WWF Danube-Carpathian Programme and EFNCP.
- Beniston, M. 2005. The Risks Associated with Climatic Change in Mountain Regions, in: Huber, U.M.; Bugmann, H.K.M.; Reasoner, M.A. (Eds.), Global

Change and Mountain Regions: An Overview of Current Knowledge. Springer Netherlands, Dordrecht, pp. 511–519. DOI:10.1007/1-4020-3508-X_51

- Beniston, M. 2003. Climatic Change in Mountain Regions: *A Review of Possible Impacts. Climatic Change* 59, 5–31. DOI:10.1023/A:1024458411589
- Bergmeier, E.; Petermann, J. & Schröder, E. 2010. Geobotanical survey of wood-pasture habitats in Europe: Diversity, threats and conservation. *Biodiversity Conservation* 19, 2995–3014. DOI:10.1007/s10531-010-9872-3
- Bîrsan, M.-V. & Dumitrescu, A. 2014. ROCADA: Romanian daily gridded climatic dataset (1961-2013) V1.0. DOI:10.1594/PANGAEA.833627
- Bojariu, R.; Bîrsan, M.-V.; Cică, R.; Velea, L.; Burcea,
 S.; Dumitrescu, A.; Dascălu, S.I.; Gothard, M.;
 Dobrinescu, A.; Cărbunaru, F. & Lenuța, M. 2015.
 Schimbările climatice de la bazele fizice la riscuri
 şi adaptare. EDITURA PRINTECH, Bucharest.
- Brandt, J. 2003. Multifunctional landscapes - Perspectives for the future. *Journal of Environmental Sciences* (China) 15, 187–192.
- Buttler, A.; Gavazov, K.; Peringer, A.; Siehoff, S.; Mariotte, P.; Wettstein, J.B.; Chételat, J.; Huber, R.; Gillet, F. & Spiegelberger, T. 2012. Erhaltung der Wytweiden im Jura: Klimatische und agrarpolitische Herausforderungen. *Agrarforschung Schweiz* 3, 346–353.
- Chetelat, J.; Kalbermatten, M.; Lannas, K.S.M.; Spiegelberger, T.; Wettstein, J.B.; Gillet, F.; Peringer, A. & Buttler, A. 2013. A contextual analysis of land-use and vegetation changes in two wooded pastures in the Swiss Jura Mountains. *Ecology and Society* 18. DOI:10.5751/ES-05287-180139
- Danell, K.; Bergström, R.; Duncan, P. & Pastor, J. 2006. Large Herbivore Ecology, Ecosystem Dynamics and Conservation, Conservation Biology. Cambridge University Press. DOI:10.1017/ CBO9780511617461

- Doniță, N.; Biriș, I.; Popescu, A.; Pauca-Comanescu, M. & Mihailescu, S. 2005. Habitatele din România.
- Dorresteijn, I.; Hartel, T.; Hanspach, J.; von Wehrden,
 H. & Fischer, J. 2013. The Conservation Value of Traditional Rural Landscapes: The Case of Woodpeckers in Transylvania, Romania. *PLoS One* 8. DOI:10.1371/journal.pone.0065236
- Dovčiak, M.; Hrivnák, R.; Ujházy, K. & Gömöry, D. 2007. Seed rain and environmental controls on invasion of Picea abies into grassland. *Plant Ecology* 194, 135–148. DOI:10.1007/s11258-007-9280-2
- Farina, A. 2006. Principles and methods in landscape ecology: toward a science of landscape. Springer, London.
- Flynn, J.P. 1973. Snowball Sampling for Voluntary Participation Research. Journal of Voluntary Action Research 2, 60–63. DOI:10.1177/089976407300200106
- Fontana, V.; Radtke, A.; Walde, J.; Tasser, E.; Wilhalm, T.; Zerbe, S. & Tappeiner, U. 2014. What plant traits tell us. Consequences of land-use change of a traditional agro-forest system on biodiversity and ecosystem service provision. *Agriculture, Ecosystems & Environment*, Vol. 186, 44–53.
- Gallandat, J.-D.; Gillet, F.; Havlickec, E. & Perrenoud, A. 1995. Typologie et systémique phyto-écologiques des, PATUBOIS.
- Gavazov, K.; Peringer, A.; Buttler, A.; Gillet, F. & Spiegelberger, T. 2013. Dynamics of forage production in pasture-woodlands of the Swiss Jura Mountains under projected climate change scenarios. *Ecology* 18, 13. DOI:10.5751/ES-04974-180138
- Gillet, F. 2008. Modelling vegetation dynamics in heterogeneous pasture-woodland landscapes. *Ecological Modelling* 217, 1–18. DOI:10.1016/j. ecolmodel.2008.05.013

- Gillet, F. & Peringer, A. 2012. Dynamic modelling of silvopastoral landscape structure: Scenarios for future climate and land use. iEMSs 2012
 Managing Resources of a Limited Planet: Proceedings of the 6th Biennial Meeting of the International Environmental Modelling and Software Society, 860–867.
- Gordon, I.J. & Prins, H.H.T. 2008. The Ecology of Browsing and Grazing, *Ecological Studies*. Springer Berlin Heidelberg, Berlin, Heidelberg. DOI:10.1007/978-3-540-72422-3
- Government of Romania, 2013. Emergency Ordinance no. 34/2013- OUG nr. 34/2013 privind organizarea, administrarea si exploatarea pajistilor permanente si pentru modificarea si completarea Legii fondului funciar nr. 18/1991.
- Hartel, T.; Dorresteijn, I.; Klein, C.; Máthé, O.; Moga, C.I.; Öllerer, K.; Roellig, M.; von Wehrden, H. & Fischer, J. 2013. Wood-pastures in a traditional rural region of Eastern Europe: Characteristics, management and status. *Biological Conservation* 166, 267–275. doi:10.1016/j.biocon.2013.06.020
- Hartel, T.; Hanspach, J.; Abson, D.J.; Máthé, O.; Moga, C.I. & Fischer, J. 2014. Bird communities in traditional wood-pastures with changing management in Eastern Europe. *Basic and Applied Ecology* 15, 385–395. DOI:10.1016/j. baae.2014.06.007
- Hartel, T.; Hanspach, J.; Moga, C.I.; Holban, L.; Szapanyos, Á.; Tamás, R.; Hováth, C. & Réti, K.O., 2018. Abundance of large old trees in woodpastures of Transylvania (Romania). *Science of the Total Environment*, 613–614, 263–270. DOI:10.1016/j.scitotenv.2017.09.048
- Hartel, T. & Plieninger, T. 2014. European woodpastures in transition: a social-ecological approach, Routledge Edition, *Agroforestry Systems*. DOI:10.1007/s10457-014-9779-1

- Hartel, T.; Plieninger, T. & Varga, A. 2015. Woodpastures in Europe. *Europe's changing woods and forests: from wildwood to managed landscapes* 61–76. DOI:10.1079/9781780643373.0061
- Hartel, T.; Réti, K.O. & Craioveanu, C. 2017. Valuing scattered trees from wood-pastures by farmers in a traditional rural region of Eastern Europe. *Agriculture, Ecosystems and Environment* 236, 304–311. DOI:10.1016/j.agee.2016.11.019
- Huber, R.; Briner, S.; Peringer, A.; Lauber, S.; Seidl, R.;
 Widmer, A.; Gillet, F.; Buttler, A.; Le, Q.B. & Hirschi,
 C. 2013a. Modeling Social-Ecological Feedback
 Effects in the Implementation of Payments for
 Environmental Services in Pasture-Woodlands.
 Ecology and Society 18, art41. DOI:10.5751/ES-05487-180241
- Huber, R.; Rigling, A.; Bebi, P.; Brand, F.S.; Briner,
 S.; Buttler, A.; Elkin, C.; Gillet, F.; Grêt-Regamey,
 A.; Hirschi, C.; Lischke, H.; Scholz, R.W.; Seidl,
 R.; Spiegelberger, T.; Walz, A.; Zimmermann, W.
 & Bugmann, H. 2013b. Sustainable land use in mountain regions under global change: Synthesis across scales and disciplines. *Ecology and Society* 18. DOI:10.5751/ES-05499-180336
- Hilpold, A.; Seeber, J.; Fontana, V.; Niedrist, G.; Rief,
 A.; Steinwandter, M.; Tasser, E. & Tappeiner,
 U. 2018. Decline of rare and specialist species across multiple taxonomic groups after grassland intensification and abandonment. *Biodiversity* and Conservation, Vol. 27, 3729–3744.
- Jacob, D.; Petersen, J.; Eggert, B.; Alias, A.; Christensen, O.B.; Bouwer, L.M.; Braun, A.; Colette, A.; Déqué, M.; Georgievski, G.; Georgopoulou, E.; Gobiet, A.; Menut, L.; Nikulin, G.; Haensler, A.; Hempelmann, N.; Jones, C.; Keuler, K.; Kovats, S.; Kröner, N.; Kotlarski, S.; Kriegsmann, A.; Martin, E.; van Meijgaard, E.; Moseley, C.; Pfeifer, S.; Preuschmann, S.; Radermacher, C.; Radtke, K.; Rechid, D.; Rounsevell, M.; Samuelsson, P.; Somot, S.; Soussana, J.F.; Teichmann, C.; Valentini, R.; Vautard, R.; Weber, B. & Yiou, P. 2014. EURO-CORDEX: New high-resolution climate change projections for European impact research.

Regional Environmental Change 14, 563–578. DOI:10.1007/s10113-013-0499-2

- & Watkins, C. Kirby, K.J. 2015. Europe's changing woods and forests: From wildwood landscapes. CABI to managed Wallingford, Publishing, Oxfordshire, UK. DOI 10.1079/9781780643373.0000
- Kuemmerle, T.; Müller, D.; Griffiths, P. & Rusu, M. 2009. Land use change in Southern Romania after the collapse of socialism. *Regional Environmental Change* 9, 1–12. DOI:10.1007/s10113-008-0050-z
- Loos, J.; Dorresteijn, I.; Hartel, T.; Abson, D.J.; Hanspach, J.; Horcea-Milcu, I.A.; Mikulcak, F. & Fischer, J. 2016. Sustainable Landscapes in Central Romania: A social-ecological study on the future of Southern Transylvania. Pensoft.
- MADR 2017. Ghidul fermierului privind ecocondiționalitatea în anul 2017. Official document emitted by the Ministry of Agriculture and Sustainable Development, Romania.
- MADR 2013. Ordinul nr. 544/2013 privind metodologia de calcul al încărcăturii optime de animale pe hectar de pajiște. Official document emitted by the Ministry of Agriculture and Sustainable Development, Romania.
- Makarewicz, K.; Schwaiger, E. & Brodsky, L. 2012. Updated High Nature Value Farmland in Europe 0–61, European Environment Agency.
- Marușca, T. 2014. Pajiștea, cel mai complex ecosistem sărăcit de ignoranță. *Revista Lumea Satului*, nr. 21 (218), 1-15 noiembrie 2014.
- Marușca, T.; Vasile, M. & Haș, E. 2014. Ghid de întocmire a amenajamentelor pastorale. Editura Capolavoro, Brașov, Romania.

- Moberg, A.; Sonechkin, D.M.; Holmgren, K.; Datsenko, N.M.; Karlén, W. & Lauritzen, S.-E. 2005. Highly variable Northern Hemisphere temperatures reconstructed from low- and highresolution proxy data. *Nature* 433, 613–617. DOI:10.1038/nature03298.1.
- Munteanu, C.; Kuemmerle, T.; Boltiziar, M.; Butsic, V.; Gimmi, U.; Lúboš Halada, Kaim, D.; Király, G.; Konkoly-Gyuró, É.; Kozak, J.; Lieskovský, J.; Mojses, M.; Müller, D.; Ostafin, K.; Ostapowicz, K.; Shandra, O.; Štych, P.; Walker, S. & Radeloff, V.C. 2014. Forest and agricultural land change in the Carpathian region—A meta-analysis of long-term patterns and drivers of change. *Land use policy* 38, 685–697. DOI:10.1016/j.landusepol.2014.01.012
- Olff, H. & Ritchie, M. 1998. Effects of herbivores on grassland diversity. *Trends in Ecology & Evolution*. DOI:10.1016/S0169-5347(98)01364-0
- Olff, H.; W. M. Vera, F.; Bokdam, J.; Bakker, E.; Gleichman, J.M.; D. de Maeyer, K. & Smit, R. 1999. Shifting Mosaics in Grazed Woodlands Driven by the Alternation of Plant Facilitation and Competition. *Plant Biology*. DOI:10.1111/j.1438-8677.1999.tb00236.x
- Öllerer, K. 2013. On the Spatio-Temporal Approaches Towards Conservation of Extensively Managed Rural Landscapes in Central-Eastern Europe. J. Landscape Ecology 6. DOI:10.2478/v10285-012-0062-8
- Pălăghianu, C. 2016. Analiza regenerarii padurii: perspective statistice si informatice. DOI:10.13140/RG.2.1.5114.1203
- Palang, H.; Printsmann, A.; Gyuró, É.K.; Urbanc, M.; Skowronek, E. & Woloszyn, W. 2006. The forgotten rural landscapes of Central and Eastern Europe. Landscape Ecology 21, 347–357. DOI:10.1007/ s10980-004-4313-x

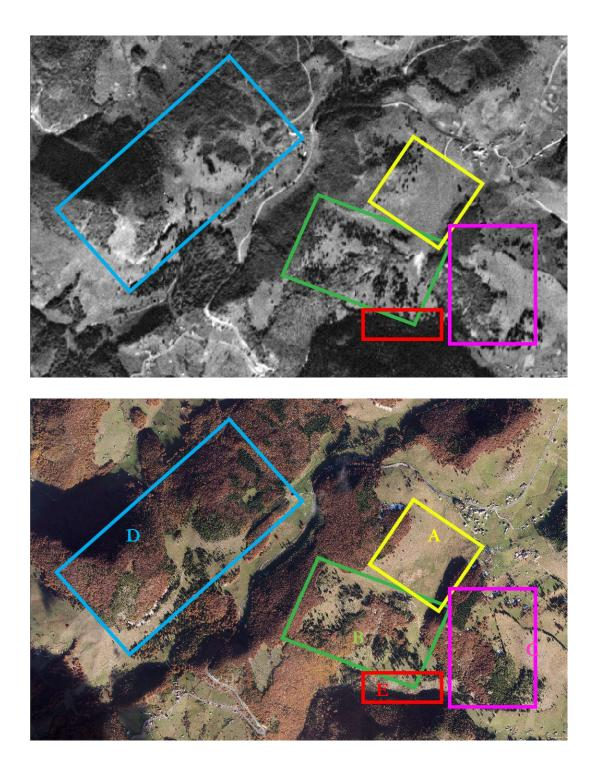
- Parlamentul României 2017. Legea nr. 175/2017 pentru modificarea și completarea Legii nr. 46/2008 - Codul silvic, precum și pentru modificarea art. 5 alin. (2) din Legea nr. 192/2010.
- Parlamentul României 2008. Codul Silvic- Legea 46/2008 (Romanian Forest Code).
- Patru-Stupariu, I. 2011. Peisaj si gestiunea durabila a teritoriului. Aplicatii la culoarul transcarpatic Bran-Rucar-Dragoslavele.
- Pătru-Stupariu, I.; Stupariu, M.-S.; Cuculici, R. & Huzui, A. 2011. Understanding landscape change using historical maps. Case study Sinaia, Romania. *J. Maps* 7, 206–220. DOI:10.4113/jom.2011.1151
- Pătru-Stupariu, I.; Stupariu, M.S.; Stoicescu, I.; Peringer, A.; Buttler, A. & Fürst, C. 2017. Integrating geo-biodiversity features in the analysis of landscape patterns. *Ecological Indicators* 80, 363–375. DOI:10.1016/j.ecolind.2017.05.010
- Pepene, N. & Popovici, B.F. 2012. Comuna Fundata, o istorie in imagini. Comuna Primariei Fundata.
- Peringer, A.; Buttler, A.; Gillet, F.; Stupariu, I.; Schulze, K.; Stupariu, M.S. & Rosenthal, G. 2017. Disturbance-grazer-vegetation interactions maintain habitat diversity in mountain pasturewoodlands. *Ecological Modelling*. DOI:10.1016/j. ecolmodel.2017.06.012
- Peringer, A.; Gillet, F.; Rosenthal, G.; Stoicescu, I.; Pătru-Stupariu, I.; Stupariu, M.-S. & Buttler, A. 2016. Landscape-scale simulation experiments test Romanian and Swiss management guidelines for mountain pasture-woodland habitat diversity. *Ecological Modelling* 330, 41–49. DOI:10.1016/j. ecolmodel.2016.03.013
- Peringer, A. & Rosenthal, G. 2011. Establishment patterns in a secondary tree line ecotone. *Ecological Modelling - ECOL Model* 222, 3120– 3131. DOI:10.1016/j.ecolmodel.2011.05.025

- Peringer, A.; Schulze, K.A.; Stupariu, I.; Stupariu, M.S.; Rosenthal, G.; Buttler, A. & Gillet, F. 2015. Multiscale feedbacks between tree regeneration traits and herbivore behavior explain the structure of pasture-woodland mosaics. *Landscape Ecology* 31, 913–927. DOI:10.1007/s10980-015-0308-z
- Peringer, A.; Siehoff, S.; Chételat, J.; Spiegelberger, T.; Buttler, A. & Gillet, F. 2013. Past and future landscape dynamics in pasture-woodlands of the Swiss Jura Mountains under climate change. *Ecology and Society* 18 (3): 11. DOI:10.5751/ES-05600-180311
- Perry, G. L. W. & Enright, N. J. 2006. Spatial modelling of vegetation change in dynamic landscapes: a review of methods and applications. *Progress in Physical Geography: Earth and Environment* 30, 47–72. DOI:10.1191/0309133306pp469ra
- Plieninger, T.; Hartel, T.; Martín-López, B.; Beaufoy,
 G.; Bergmeier, E.; Kirby, K.; Montero, M.J.;
 Moreno, G.; Oteros-Rozas, E. & Van Uytvanck,
 J. 2015. Wood-pastures of Europe: Geographic coverage, social-ecological values, conservation management, and policy implications. *Biology and Conservation* 190, 70-79. DOI:10.1016/j.
 biocon.2015.05.014
- Plieninger, T.; Pulido, F. J. & Konold, W. 2003. Effects of land-use history on size structure of holm oak stands in Spanish dehesas: implications for conservation and restoration. *Environmental Conservation* 30, 61–70. DOI:10.1017/ S0376892903000055
- Riahi, K.; Rao, S.; Krey, V.; Cho, C.; Chirkov, V.; Fischer,
 G.; Kindermann, G.; Nakicenovic, N. & Rafaj,
 P.,2011. RCP 8.5-A scenario of comparatively high greenhouse gas emissions. *Climatic Change* 109, 33–57. DOI:10.1007/s10584-011-0149-y
- Roellig, M.; Costa, A.; Garbarino, M.; Hanspach, J.; Hartel, T.; Jakobsson, S.; Lindborg, R.; Mayr, S.; Plieninger, T.; Sammul, M.; Varga, A. & Fischer, J. 2018. Post Hoc Assessment of Stand Structure Across European Wood-Pastures: Implications for Land Use Policy. *Rangeland Ecology and Management* 72 (5),526-535. DOI:10.1016/j. rama.2018.04.004

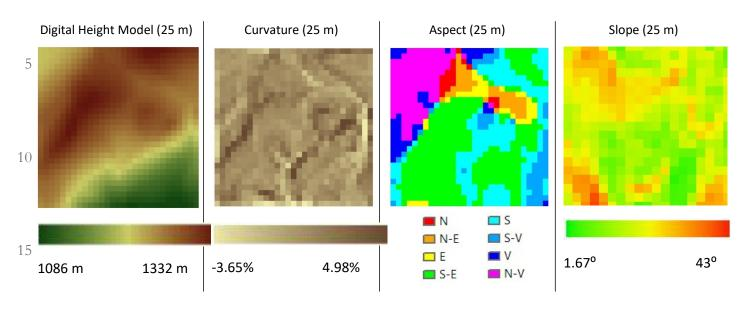
- Roellig, M.; Dorresteijn, I.; Wehrden, H. Von; Hartel, T. & Fischer, J. 2014. Brown bear activity in traditional wood-pastures in Southern Transylvania , Romania Brown bear activity in traditional wood-pastures in Southern. Ursus 25, 43–52. DOI:10.2192/URSUS-D-13-00007.1
- Smit, C.; Béguin, D.; Buttler, A. & Müller-Schärer, H. 2005. Safe sites for tree regeneration in wooded pastures: A case of associational resistance? *Journal of Vegetation Science* 16, 209–214. DOI:10.1111/j.1654-1103.2005.tb02357.x
- Smit, C.; L. Ruifrok, J.; van Klink, R. & Olff, H. 2015. Rewilding with large herbivores: The importance of grazing refuges for sapling establishment and wood-pasture formation. *Biology and Conservation* 182, 134-142 DOI:10.1016/j. biocon.2014.11.047
- Sutcliffe, L.; Akeroyd, J.; Page, N. & Popa, R. 2015a. Combining Approaches to Support High Nature Value Farmland in Southern Transylvania, Romania. *Hacquetia* 14, 53–63. DOI:10.1515/ hacq-2015-0011
- Sutcliffe, L.; Batáry, P.; Kormann, U.; Báldi, A.; Dicks, L. V.; Herzon, I.; Kleijn, D.; Tryjanowski, P.; Apostolova, I.; Arlettaz, R.; Aunins, A.; Aviron, S.; Baležentienė, L.; Fischer, C.; Halada, L.; Hartel, T.; Helm, A.; Hristov, I.; Jelaska, S.D.; Kaligarič, M.; Kamp, J.; Klimek, S.; Koorberg, P.; Kostiuková, J.; Kovács-Hostyánszki, A.; Kuemmerle, T.; Leuschner, C.; Lindborg, R.; Loos, J.; Maccherini, S.; Marja, R.; Máthé, O.; Paulini, I.; Proença, V.; Rey-Benayas, J.; Sans, F. X.; Seifert, C.; Stalenga, J.; Timaeus, J.; Török, P.; van Swaay, C.; Viik, E. & Tscharntke, T. 2015b. Harnessing the biodiversity value of Central and Eastern European farmland. *Diversity and Distributions* 21, 722–730. DOI:10.1111/ ddi.12288
- Sutcliffe, L.; Paulini, I.; Jones, G.; Marggraf, R. & Page, N. 2013. Pastoral commons use in Romania and the role of the Common Agricultural Policy. *International Journal of the Commons* 7, 58–72. DOI:10.18352/ijc.367

- Tucker, G. & Beaufoy, G. 2014. Common Framework for Biodiversity-Proofing of the EU Budget General guidance. Report to the European Commission, Institute for European Environmental Policy, London.
- van Vuuren, D.P.; Stehfest, E.; den Elzen, M.G.J.; Kram,
 T.; van Vliet, J.; Deetman, S.; Isaac, M.; Goldewijk,
 K. K.; Hof, A.; Beltran, A. M.; Oostenrijk, R. & van
 Ruijven, B. 2011. RCP2.6: Exploring the possibility
 to keep global mean temperature increase below
 2°C. *Climatic Change* 109, 95–116. DOI:10.1007/
 s10584-011-0152-3
- Vandenberghe, C.; Freléchoux, F.; Moravie, M.-A.; Gadallah, F. & Buttler, A. 2007. Short-Term Effects of Cattle Browsing on Tree Sapling Growth in Mountain Wooded Pastures. *Plant Ecology* 188, 253–264. DOI:10.1007/s11258-006-9160-1
- Vera, F. W. M. 2000. Grazing ecology and forest history. CABI Publishing, Wallingford, Oxfordshire, UK.

Appendix 1: Comparison of 1977 and 2013 aerial images of the study area. Sources: US Geological Survey (1977) and WindLand research project (2013 image); Time frame: 36 years - covering one generation of spruce. easily accessible terrain, to settlements: A: Pasture on close no encroachment after the 25-year post-communism period, ongoing intensive land even due to use. B: Maintenance of a wood-pasture mosaic; includes the simulation area selected for this paper. C: Visible effects of land use change on two sides of a fence: forest encroachment to the West, of lower intensity to the East (trees even encroach inside the fenced area). This shows that a period of 30 years is sufficient for a dramatic loss of open pasture to spruce thickets. Moreover, it shows that encroachment may extend up to a distance of 150 meters, which confirms the analysis of Dovčiak et al. 2007. Forest densification in the proximity of commonage pastures (part D: of Argeş county). E: Visible logging area

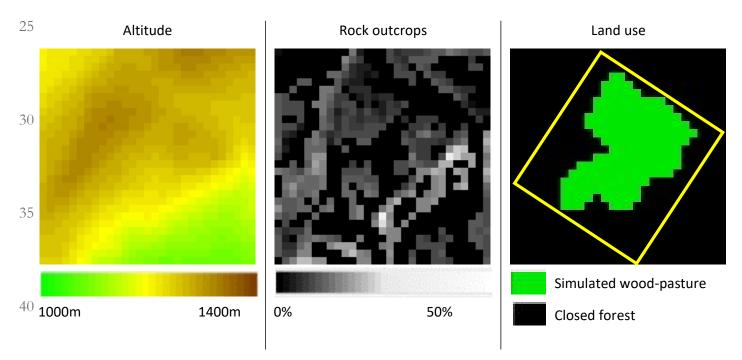


1 Appendix 2: Topography input data– ArcGIS display



20

Appendix 3: The spatial representation of the simulated landscape in WoodPaM



45

49

Appendix 4: Development of the spatial distribution of habitat types (see Appendix 5 for habitat definitions) along all scenarios (see Tab. 2) at the three analytical time steps. Maps of simulated habitat types for all scenarios, in the three analytical time steps (2013, 2050 and 2099).

	Scenario	Gr0.3 (0.3 ABU ha ⁻¹)	Gr0.4 (0.4 ABU ha ⁻¹)	Gr0.5 (0.5 ABU ha ⁻¹)	Gr0.6 (0.6 ABU ha ⁻¹)	Gr0.7 (0.7 ABU ha ⁻¹)
1. Current	2013	*	2	22	2	>
hange	2050	- 20	- 20	22	- 20	- 🏂
nate cl	CLIM2.6, noSC	- T				
2. Near climate chang <mark>e</mark>	CLIM2.6, SC	2	2	22	>	2
ge	2099	-			-	- Ca
ite chan	CLIM2.6, noSC	-			18 C	-
3. Far climate chang <mark>e</mark>	CLIM2.6, SC	2	22	27	2	
nge	2050			-	-	- Co
4. Near climate chang <mark>e</mark>	CLIM8.5, noSC	- - -			1. A. S. C.	61
	CLIM8.5, SC	۵	*	22	۵	۶
e	2099	- 🔥 -	-		-	-
5. Far climate chang <mark>e</mark>	CLIM8.5, noSC	<i></i>	-	- * **	1. C	- * *
	CLIM8.5, SC	2	2	27		۵
1/2/3/4						

Appendix 5: Legend and structural definition of habitat types based on phytosociological analysis(Gallandat et al. 1995)

Code	Definition of phytocoenosis type
1	Unwooded pasture with tree cover below 1%.
2	Sparsely wooded pasture with tree cover ranging between 1% and 20%, trees or bushes being mostly scattered.
3	Densely wooded pasture with tree cover ranging between 20% and 70%, with trees clustered in thickets.
4	Grazed forest with tree cover higher than 70%, appearing as forest with a closed canopy.

When analysing scenario Gr0.3 (0.3 ABU ha⁻¹), the corresponding maps clearly illustrate forest encroachment (the lack of true open pasture) under all climate and shrub-cutting scenarios. The maximum livestock density (0.7 ABU ha⁻¹) led to an almost treeless pasture. The optimum grazing scenario Gr0.5 (0.5 ABU ha⁻¹) maintained habitat mosaics when combined with shrub-cutting, but led to forest encroachment when pasture cleaning lacked and climate warming was intense. An increased grazing pressure of 0.6 ABU ha⁻¹ maintained open pastureland under near and future climate change.

On a horizontal analysis, the maps corresponding to hot climate show that pasture management relying solely on grazing threaten large parts of pastureland with tree encroachment.

Appendix 6: In red: landscape areas for which the simulated tree cover exceeds 40% of the cell and which therefore might become included into forest and segregated from pastureland.

	Scenario	Gr0.3 (0.3 UVM/ha)	Gr0.4 (0.4 UVM/ha)	Gr0.5 (0.5 UVM/ha)	Gr0.6 (0.6 UVM/ha)	Gr0.7 (0.7 UVM/ha)
Current	2013	27	\mathcal{D}			
te change	2050 CLIM2.6, noSC	2	27	ð	2	2
Near climate chang <mark>e</mark>	CLIM2.6, SC	27	Þ	2		
e change	2099 CLIM2.6, noSC	2	2	2	æ	2
Far climate change	CLIM2.6, SC	27	22			
e change	2050 CLIM8.5, noSC	27	2	25	2	2
Near climate change	CLIM8.5, SC	2	27	æ		
change	2099 CLIM8.5, noSC	2	2	27	27	æ
Far climate change	CLIM8.5, SC	27	27	æ		

```
Landscape Online – supported by the International Association for Landscape Ecology and its community
```